



SEAMInd Project

Monitoring and Indicators to Support the National Ocean Strategy (NOS) Considering a Sustainable Development Perspective

Conceição Santos Head of Strategy Department conceicao.santos@dgpm.mam.gov.pt

23th January 2014





Índex:

NOS 2013-2020: Strategic Monitoring Framework



SEAMInd Project





NOS 2013-2020: Strategic Monitoring Framework




SEAMInd Project





Development Model

The NOS 2013-2020 proposes a sustainable development model that is based on the Ocean, in articulation with coastal zone, grounded on knowledge, which guarantee that Portugal faces the challenges that promotion, growth and competitiveness of the ocean economy imposes.

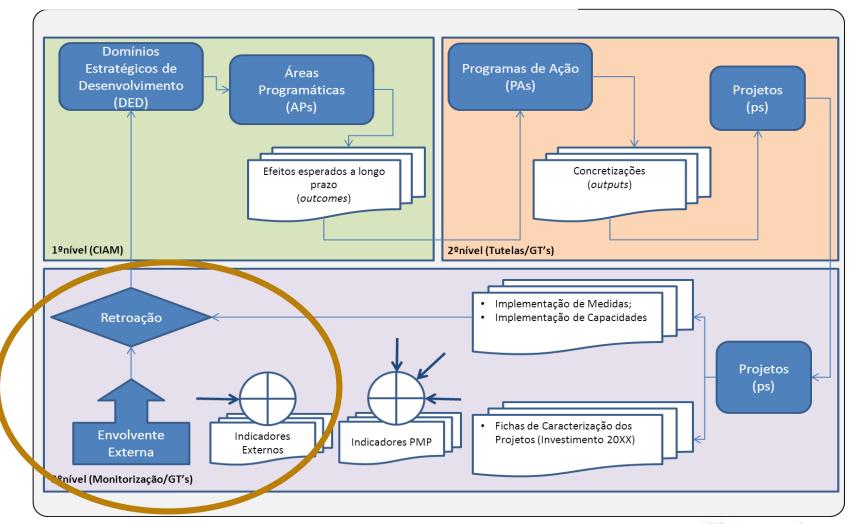


This model is in parallel with:

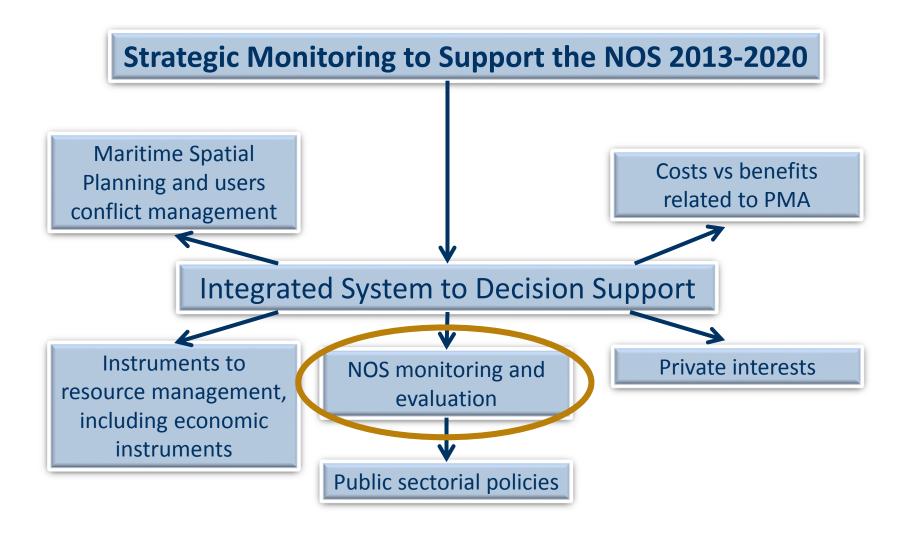
- The Blue Growth model in the contexto of the Integrated Maritime Policy of the EU which is considered, in this context, the maritime contribution to achieve the goals established by European Strategy 2020
- The green growth discussed in Rio + 20 (August 2012) and expressed in the respective Declaration The Future We Want



General Framework for Monitoring, Evaluation and Feed-back Answer







MINISTRY OF AGRICULTURE



NOS 2013-2020: Strategic Monitoring Framework



SEAMInd Project







OBJECTIVE

Implement a restricted number of relevant indicators to check the NOS 2013-2020 results, considering a sustainable development perspective.



Typology of Potential Clients

- ICMA (PT CIAM) global and sectorial view
- Authorities/ministeries global and sectorial view, economic sectors and environmental issues for which is responsable
- Entities responsable for public projects and instruments data for maritime Spatial Planning, Marine Strategy Framework Directive, OSPAR, European Environmental Agency (EIONET), Integrated Maritime Policy – Blue Growth in the Atlântic, Smart Cities and Communities
- **Private sector** background information, national comercial ports, financial institutions, companies involved in *Blue Growth*
- Public in general strategic communication in support of Ocean policies



Deliverables

National Ocean Strategy 2013-2020

Strategic Objectives

Action Programmes Objectives



Radar of Mar-Portugal




Tableau de Bord

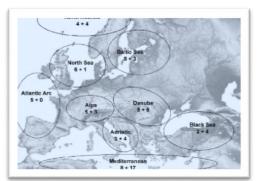


Articulation between policies





Territory – Scale, stakeholders

















Levels of policies coordination

National Ocean Strategy IMP EU – Atlântic Strategy Europe2020 Partnership Agreement (European Funds) **National** Operational Programs (National) European Strategy for SD Research and Innovation Strategy (RIS) Horizon 2020, COSME, LIF National Strategy for SD Vertical integration Regional Operational Programs Regional Research and Innovation Regional Strategy (RIS) Local strategies (e.g. cities strategies) Local International level National Level Intersectoral apprach **Horizontal integration**



Project cicle

Concepts

Methodology

Conceptual matrix

Broad strategic framework

Implementation

Improvement

Pilot test - Fishing, aquaculture and fishing industry

Methodology test

New clientes, **Interests**

Tableau de Bord

Indicators selection

Radar

International commitments (goals, objectives)

Indicators demand

Sectorial Plans/ National Plans and policies

Indicators supply

Who, which statistics/ surveys/ oceanographic capaigns

Oriented discussion

Auscultation of stakeholders

Other important areas of interest of the stakeholders

Indicators

Pre-selection

Discussion of the indicators listed



		Pillars				
WG	Domains	Governance	Econ	omy	Social	Environment
WG 1	Education, Science and technol.					
WG 2	Culture and Communication					
WG 3	Security and Protection					
WG 4	Ocean/Atmosphere and Int. Syst		S	S		
WG 5	Fishing, Aquaculture, F. Industry		Common indicators	Specific indicators		
WG 6	Marine Biotechnology		n ind	indic		
WG 7	Marine Mineral Resources		nmo	ecific		
WG 8	Marine Energy Resources		Col	Sp		
WG 9	Shipping, Ports and Logistics					
WG 10	Nautical Leisure, Sports, Tourism					
WG 11	Shipbuilding, Repair and Maint.					
WG 12	Coastal engineering					

Global Coordination (DGPM)

Scientific Support Group





SEAMInd – 1 st cycle

Which international commitments?



- RIO +20
- Europe 2020
- IMP Atlantic Action Plan
- MSFD

Which national strategies and policies?



- RIS 3 (nacional)
- National Strategy for SD
- OPs

Which geographic scale?



- National
- Regional (NUT II)

❖ Which temporal scale?



Annual (n-1)

Which criteria for indicators selection?



- Policy relelevance (Strategic Obj./LT)
- Analytical soundness
- Measurabiliy
- Communication
- Based on credible and continuing statistics, available with adequate desagregation





SEAMInd – 1 st cycle

Vertical and International Integration

Internacional

National

Regional

Monitoring indicators	Operational Programs	NOS 2013 - 2020	IMP Atlantic Action Plan	
	Priorities	Strategic Objectives	Priorities	
Results indicators		Programme Areas Objectives	Specific Objectives	

Intersectoral

Horizontal Integration



SEAMInd – 1 st cycle

Pilot test - Fishing, Aquaculture and Fishing Industry

Objective: to test the methodology

Beginning: 29th October 2013

Ending: June 2014 **Coordination:** DGPM

Team: INE, DOCAPESCA, DGRM, IPMA

Shipping, Ports and Logistics

PORTOPIA - Ports Observatory for Performance Indicator Analysis

Participants: e.g. Universities; European

Seaports Organisation; companies;...

National participant - Glintt Inov

Take stock

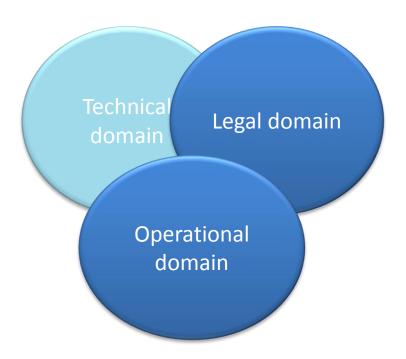
Educação, Ciência e Tecnologia Research and Innovation

IMP – Portugal Country Fiche
Contacts with INE and FCT
Work with FCT – RIS 3 versus NOS, Horizon
2020 Blue Growth Package versus NOS



Connection with NIPIM@R

Implementation



Information sharing

Information visualisation in specific context

Partner in the NIPIM@R Project
Model for information
sharing/visualisation on
Sustainable Development Pillars –
Governance, Economy, Social and
Environment